



8. FORESTRY				
Non Wood Forest Product Management				
Details	2012	2013	2014	201
No. of Household in Non Wood Forest Product Management Group.	84	84	84	84
No. of Non Wood Forest Product Manage-	2	2	2	

9,500

9,500

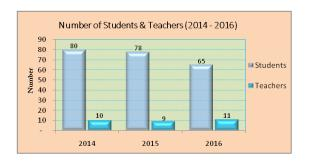
Area under Non Wood Forest Product established (acres)

Note: Forestry data as of September, 2015

Source: Dzongkhag Forest Sector, Thimphu Dzongkhag.

9. COMMUNICATION					
Details	2012	2013	2014	2015	2016
Number of Mobile Towers					
Bhutan Telecom Ltd	3	3	3	3	4
Tashi InfoComm Ltd	-	-	-	-	3
Number of villages with Mobile Network					
Total No. of Villages	41	41	41	41	41
Bhutan Telecom	35	35	35	35	31
Tashi InfoComm. Ltd	-	-	-	-	9
Mobile Network Coverage in Percentage	85.4	85.4	85.4	85.4	75.6

Note: Communication data as of December, 2016 Source: 1. Bhutan Telecom, Thimphu 2. Tashi Info Comm. Ltd, Thimphu.

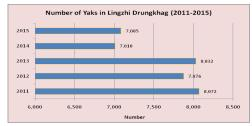


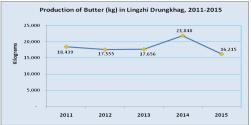
10. LIVESTOCK					
Livestock Population					(Number)
Details	2011	2012	2013	2014	2015
Cattle	4	4	-	7	-
Yak	8,072	7,876	8,032	7,010	7,085
Equine	933	904	988	933	1,026
Poultry	93	21	2	-	-
Cat	57	56	44	46	69
Dog	130	117	254	187	236
Livestock Production					
Details	2011	2012	2013	2014	2015
Fresh Milk (litres)	413,201	393,235	384,244	465,459	343,630
Butter (kg)	18,439	17,555	17,656	21,848	16,215
Dried Cheese (Chugu)	26,845	26,659	32,734	40,232	29,968
Yak Meat (kg)	17,650	6,370	32,550	30,160	37,670

Note: i) Livestock data is collected annually, data for 2016 will be collected and available by end of December, 2016

li) Annual Livestock Survey, 2015

Source: Dzongkhag Livestock Sector, Thimphu Dzongkhag.





#### 11. REVENUE Details 2011 2012 2013 2014 2015 Land Tax 108.72 3,555.36 887.76 866.04 811.08 House Tax 1,910.00 2,160.00 2,250.00 2,250.00 Life Insurance 44,145.00 43,875.00 45,990.00 46,045.00 6,835.00 17,387.00

Note: Revenue data as of December, 2015 Source: Drungkhag Revenue Sector, Lingzhi Drungkhag

12. ROADS & BRIDGES					
Roads (Length in Km)					
Details	2012	2013	2014	2015	2016
Gewog Connectivity Roads	-	-	11.000	12.000	23.000
Farm Roads	-	-	-	-	
Bridges					(Number)
Details	2012	2013	2014	2015	2016
Wooden bridge	37	39	41	43	47

Note: Data as of December, 2016

Source: 1. Department of Roads, Thimphu Region.

2. Gewog Administration Office, Lingzhi Drungkhag





# र्रि श्चीरःयाबिः इंटः विया

भ न्दीत वर्षे: २०१६ वर्षेते: तुर:|वया:हेश:नधुन:वहुर:वहुरश|

# **Drungkhag At a Glance**

(2016)



### Lingzhi Drungkhag

Gewog	Population <sup>1</sup>	Households <sup>2</sup>	Villages <sup>2</sup>
Soe	183	29	9
Lingzhi	495	78	12
Naro	189	69	20
Total	867	176	41

Source: <sup>1</sup>Population & Housing Census of Bhutan, 2005 <sup>2</sup>Gewog Administration Office, Lingzhi Drungkhag



### Statistics Office Dzongkhag Administration Thimphu

Phone: 00975-333574
Email: tenzin@thimphu.gov.bt
Thimphu Dzongkhag's Website: www.thimphu.gov.bt

ISBN 978-99936-981-2-8

#### 1. GENERAL INFORMATION Area (Sq.km) 846.043 Meters above Sea level 4,083 Total Area under Forest (Acres) 16,523.58 Forest Cover (%) 7.9 Location of Drungkhag Office Zamithang Administrative Units Gewogs Chiwogs 15 41 Villages Households 176 Population 867 Administrative Staffs Gup Mangmi 3 Gewog Administrative Officer Tshogpas 10

Source: 1. Gewog Administration, Thimphu Dzongkhag 3. National Land Commission, Thimphu 2. Dzongkhag Forestry Sector, Thimphu.

2. DRUNGKHAG CIVIL SE	RVANTS				
Details	2012	2013	2014	2015	2016
Drungkhag Civil Servants	23	23	23	23	27

Source : Human Resource Office, Thimphu Dzongkhag

3. CULTURE (numbers)						
Details	2012	2013	2014	2015	2016	
Government owned Lhakhang	1	1	1	1	1	
Royal owned Lhakhang	-	-	-	-	-	
Communtiy owned Lhakhang	5	5	5	5	5	
Private owned Lhakhang	-	-	-	-	-	
Chortens	30	30	30	30	30	
Lobda	-	-	-	-	-	
Shedra	1	1	1	1	1	
Drupdey	-	-	-	-	-	
Gomdey	-	-	-	-	-	
Gelong Dratshang	1	1	1	1	1	
Anim Dratshang	-	-	-	-	-	

Note: Cultural data as of December, 2016 Source : Dzongkhag Culture Sector, Thimphu Dzongkhag

4. BHUTAN DEVELOPMENT BANK							
Name of Gewog	Total # of Clients	Total Amount	Recovery Rate				
Soe	32	1,462,832	93.1				
Lingzhi	10	769,852	98.6				
Naro	104	7,320,874	90.1				
Total	145	9,553,558	91.2				

Note: Rural Credit data as of December, 2016. Source : Bhutan Development Bank Ltd, Thimphu Branch.



Infrastructure	2014	2015	2016
NFE Centers	1	1	-
Extended Classroom	2	2	2
Primary Schools	1	1	1
Students Enrolment	2014	2015	2016
NFE Centers	9	120	-
Extended Classroom	24	24	16
Primary Schools	56	54	49
Teachers Enrolment	2014	2015	2016
NFE Centers	1	1	-
Extended Classroom	4	4	5
Primary Schools	6	5	6
Number of Students	2014	2015	2016
Number of Male	46	45	33
Number of Female	34	33	32
Total	80	78	65
Number of Teachers	2014	2015	2016
Number of Male	8	7	8
Number of Female	2	2	3
Total	10	9	11

Note: Education data as of March, 2016

Source : Dzongkhag Education Sector, Thimphu Dzongkhag

6. HEALTH					
Type of Health Facilities.					
Details	2012	2013	2014	2015	2016
BHU-II	2	2	3	3	3
ORC with shed	1	1	1	1	1
Health personnel					
Details	2012	2013	2014	2015	2016
Health Assistant	3	3	5	5	3
Sowa Menpa	-	-	-	1	1
Number of OPD and General Consultatio	n.				
Detail	2011	2012	2013	2014	2015
Patient Attendance					
OPD Attendance, New Cases	617	558	1,137	1,221	1,679
Old Cases	10	17	47	70	188
Consultation done by HA	627	575	1,184	1,291	1,882
Number of Users of Family Planning Met	hods by Typ	e e			
Details	2011	2012	2013	2014	2015
New IUD Inserted	1	-	-	-	-
Oral pills(No. of Cycles issued) <sup>1</sup>	6	7	123	143	333
DMPA(No. Injected) <sup>2</sup>	40	44	181	188	209
Vasectomy	20	13	7	5	13
Tubectomy	4	5	2	2	12
No. of Condom issued ( In pieces)	1,440	2,160	2,366	2,945	2,772



lealth Facilities						
Details	2011	2012	2013	2014	2015	
Fotal population within 3 hrs reach to nealth facility	324	339	472	521	662	
Proportion of population within 3 hrs walking distance of a health facility (%)	71.5	73.7	78.5	72.5	91.4	
Total Population access to safe drinking water	428	426	538	688	697	
Population access to safe drinking water (%)	94.5	92.6	89.5	95.7	96.3	
Deliveries attended by trained personnel (%)	100.0	100.0	100.0	100.0	100.0	
Vater and Sanitation Facility.						
Details	2011	2012	2013	2014	2015	
Total Households (Health Sector)	81	82	117	161	166	
Number of Households - Have piped water supply	75	70	85	151	159	
Number of Households - Pipe water not unctioning	6	12	32	10	7	
Coverage of RWSS (%)	92.6	85.4	72.6	93.8	95.8	
Number of Household with Sanitation atrine	78	75	105	157	166	
Coverage of Sanitary Latrines (%)	96.3	91.5	89.7	97.5	100.0	
Orainage & Footpath (%)	92.6	78.0	88.0	86.3	86.1	
Coverage of Household with Garbage Pit (%)	100.0	91.5	86.3	81.4	100.0	

Note : Health data as of December, 2015

Source : Dzongkhag Health Sector, Thimphu Dzongkhag

7. AGRICULTURE									
Details	2012	2013	2014	2015	2016				
Agricultural units									
Number of Green House	-	-	-	-	4				
Number of Power Tillers	-	-	-	6	6				

Number of Power Tillers	-	-	-	6	6				
Agriculture Land Cultivated and Land Holdings by Farmers, (2015)									
Details	Wet land	Dry land	Orch	nad	Total area				
Gewog Agriculture Land Cultivated by Types, (Cultivated by Farmers)	-	72.55	1	.50	74.05				
Gewog Land Holdings by Types, (Dzongkhag Land Record Data)	-	76.34		-	76.34				
Major Crops Production, 2015									
Detail	Area (Acres)	Producti	Production (MT)		Yield (Kg/Acre)				
Barley	2.00		0.400		200				
Major Vegetables Crop Production, 2015									
Details	Area (acres)	Producti	on (MT)	Yield (Kg/acre)					
Potato	8.60		26.107	3,035.67					
Cabbage	6.00		11.332		1,888.67				
Cauliflower	4.40		4.202		955.00				
Radish	9.00		16.311		1,812.33				
Beans	5.50		8.938		1,625.00				
Green Leaves	7.00		11.900		1,700.00				

Source: Dzongkhag Agriculture Sector, Thimphu Dzongkhag

